Sediment Management for Coastal Restoration in Louisiana



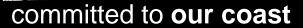
-Role of Mississippi and Atchafalaya Rivers

Syed M. Khalil

Louisiana Applied Coastal Engineering & Science (LACES) Division

9th INTECOL International Wetlands Conference: Wetlands in a Complex World

Orlando, FL June 8, 2012



Delta Plain Degradation Wetland Loss In Coastal Louisiana

ROLE OF RIVERS

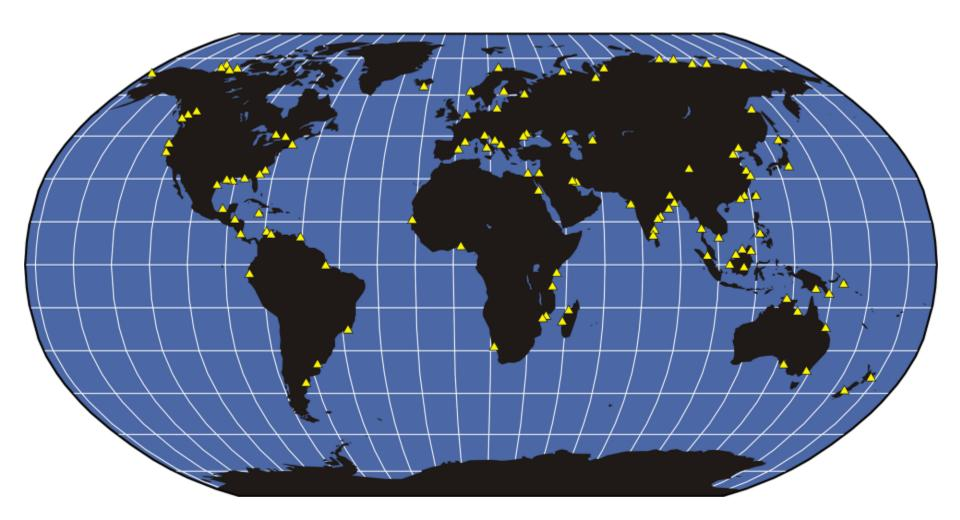
NAVIGATION, FLOOD CONTROL, ECOSYSTEM RESTORATION

SEDIMENT

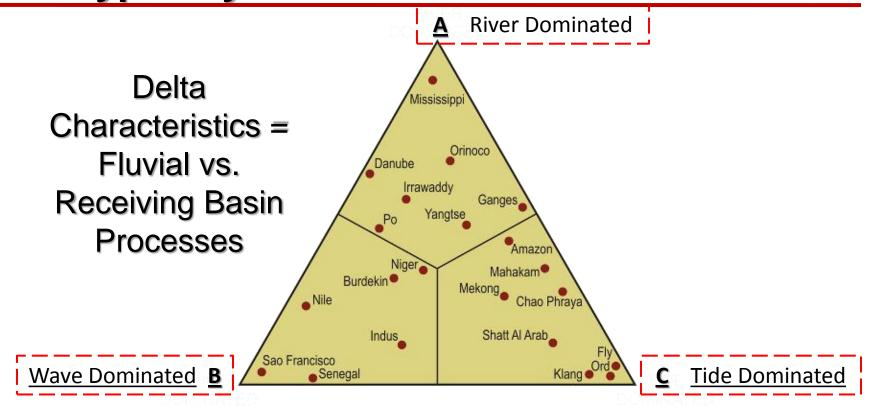
- OFFSHORE SEDIMENT SOURCES DEDICATED DREDGING
- FLUVIAL/RIVERINE SOURCES (RENEWABLE)
 - SEDIMENT DIVERSIONS
 - FEDERAL NAVIGATIONAL CHANNEL MAINTENANCE DREDGING
 - DEDICATED DREDGING OF RIVERBED SEDIMENT
 - DEDICATED DREDGING PLUS TRANSPORTATION BY PIPELINE

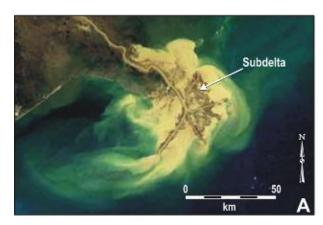
SEDIMENT MANAGEMENT - LASMP

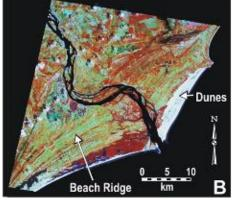
Major Deltas of the World




Delta Types by Dominant Processes (modified Galloway, 1975)

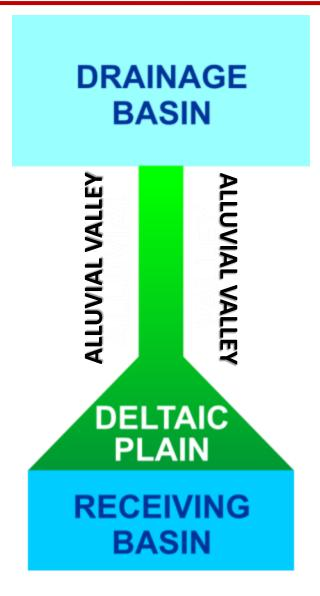








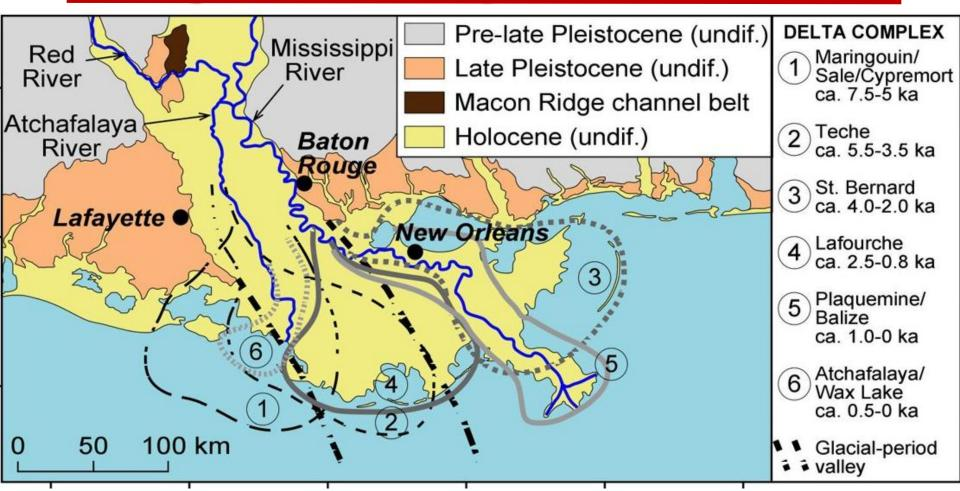
Components of a River-Delta System



Importance of Receiving Basin in Delta System

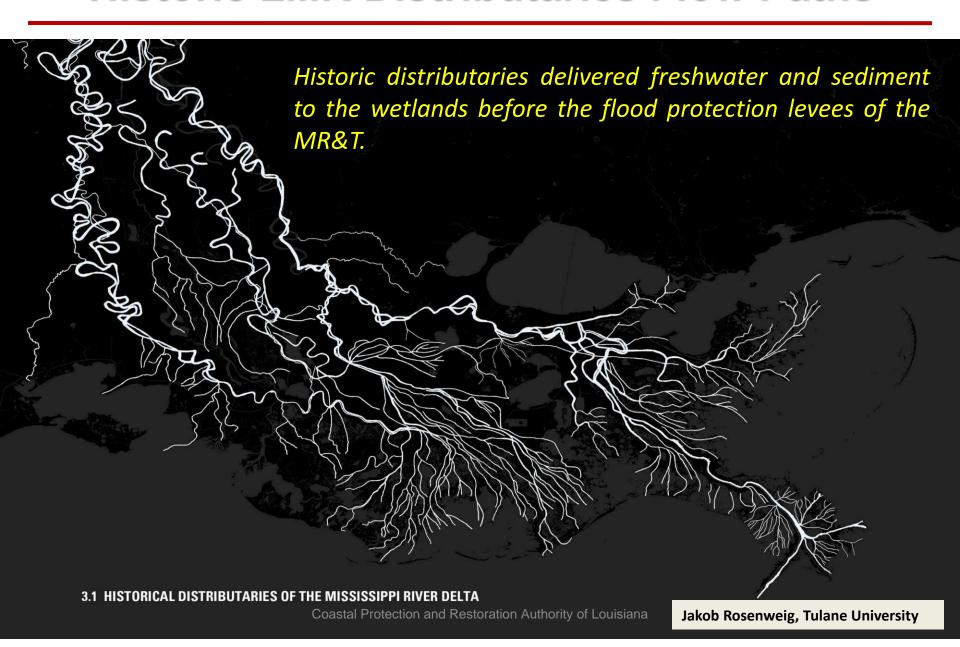


Regional Geological Framework

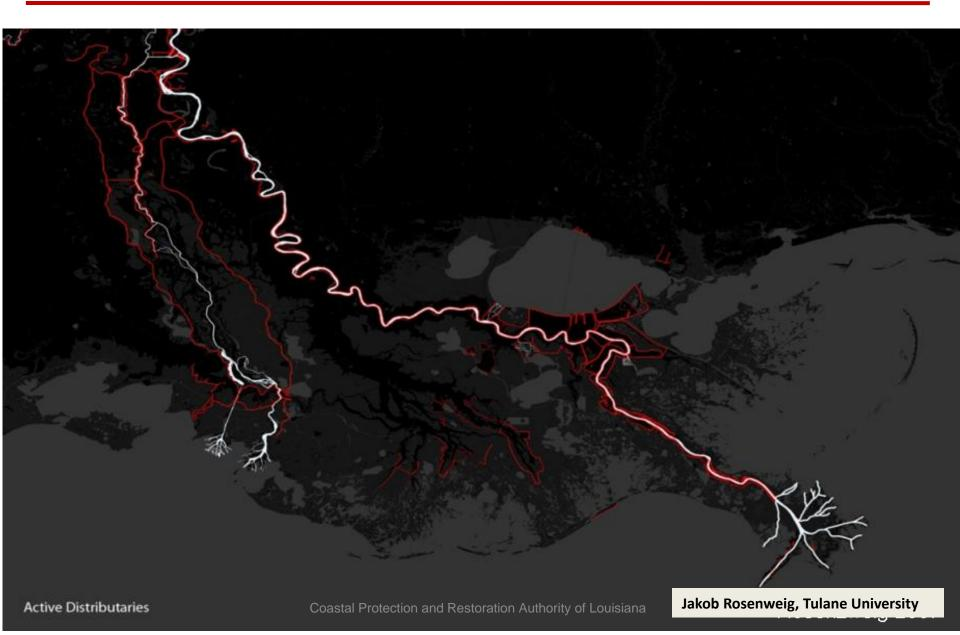


- Sediment resources will depend upon the REGIONAL GEOLOGY which is a TYPICAL DELTAIC FRAMEWORK developed over 7000 years of geological history due to delta switching/AVULSION
- 2. RESTORATION STRATEGIES should be based on understanding of process

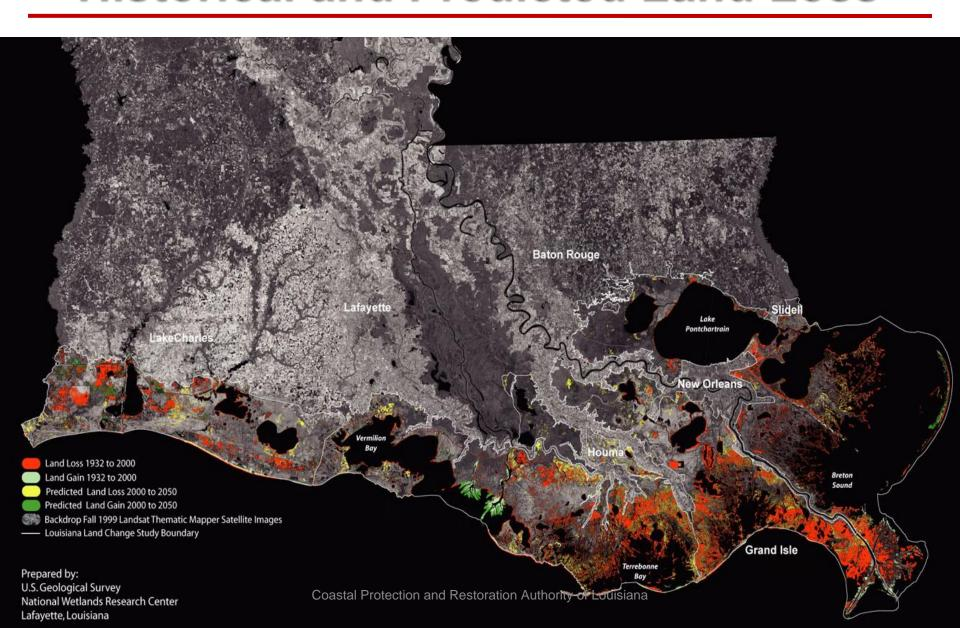
Historic LMR Distributaries Flow Paths



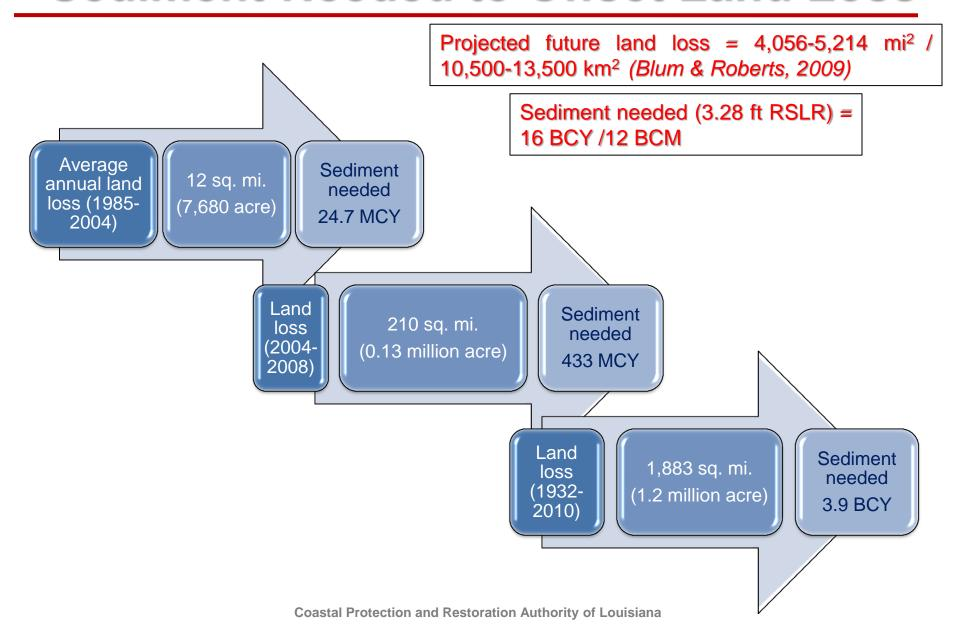
Contemporary Distributary Flow Paths



Historical and Predicted Land Loss



Sediment-Needed to Offset Land Loss



Sediment Resources for Restoration

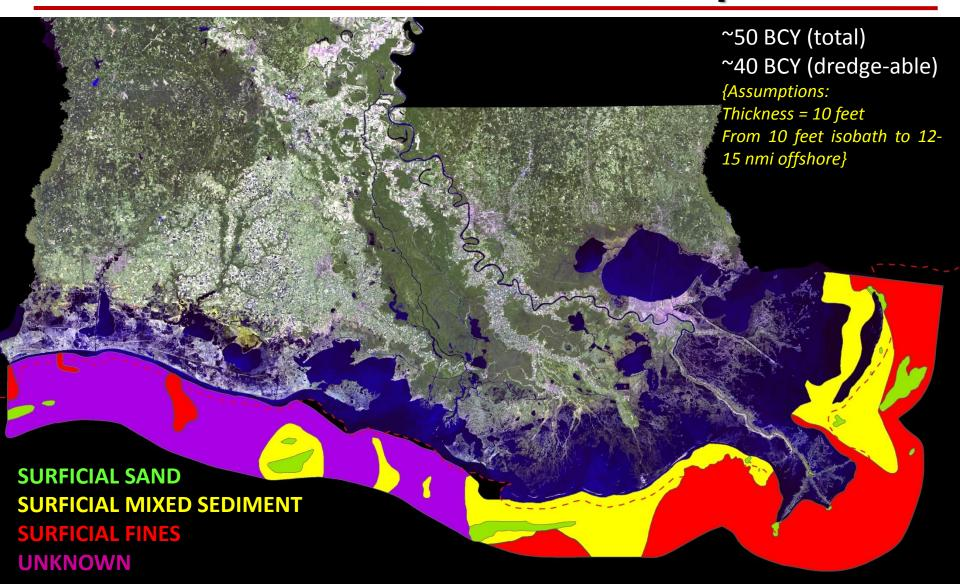
Offshore Sand/Sediment Sources

- Buried Paleo-channels (sand bodies with silt/clay overburden)
- Ebb/Flood Deltas
- Sand Shoals (offshore shoals containing larger volumes)

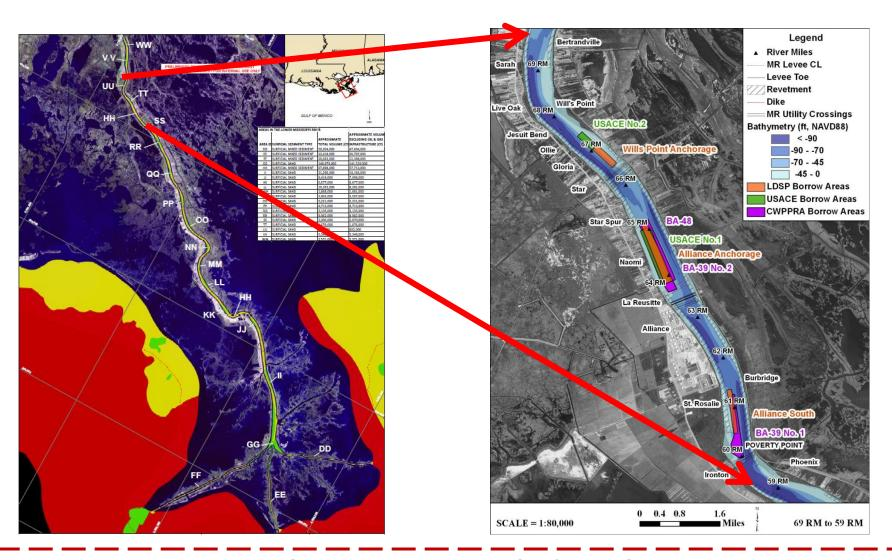
Fluvial/Riverine (Renewable) Sand/Sediment Sources

- Sand/Sediment transported to Gulf of Mexico
- Sand/Sediment (suspended & bed load)
- Sand/sediment dredged from federal navigational channel
- Sand/sediment via diversion

Offshore Sediment Distribution Map & Volume

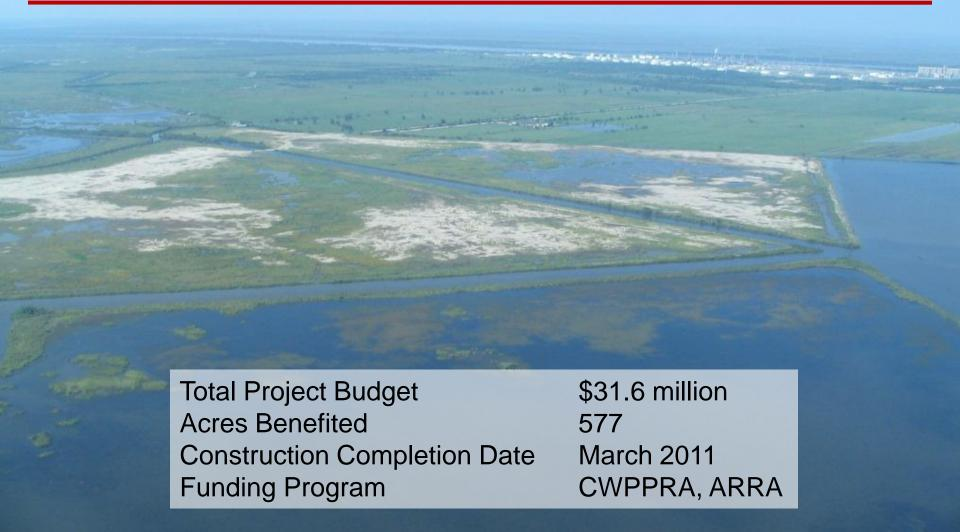


L M R Sediment Distribution & Volume

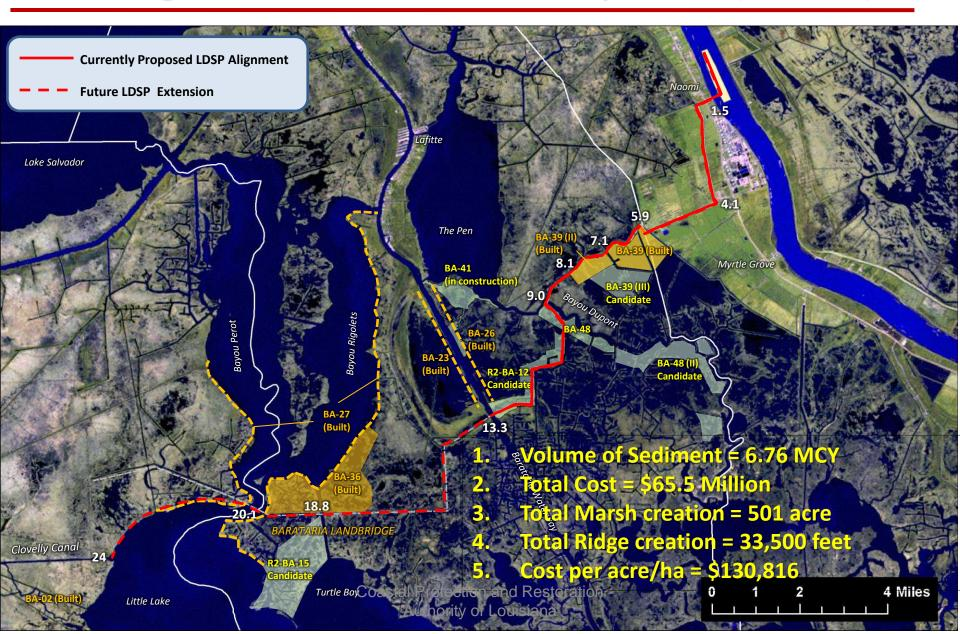


Total Sand Volume: ~0.4 BCY / 0.3 BCM Dredge-able Sand Volume: ~0.37 BCY / 0.28 BCM

Mississippi River Sediment Delivery System Bayou Dupont (BA-39)



Long Distance Sediment Pipeline (BA-43)

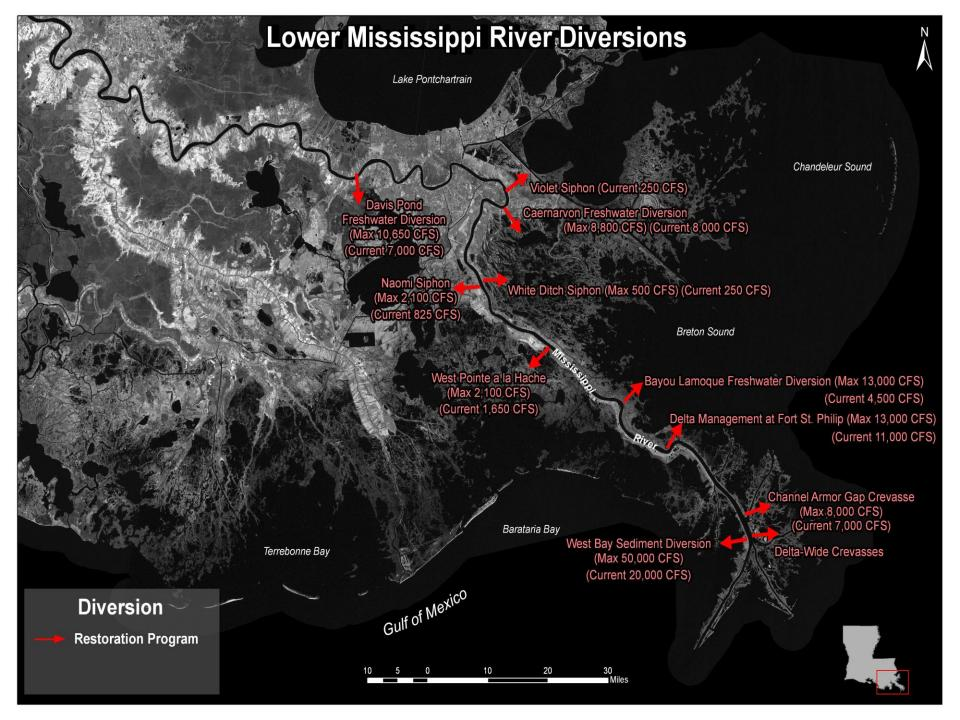


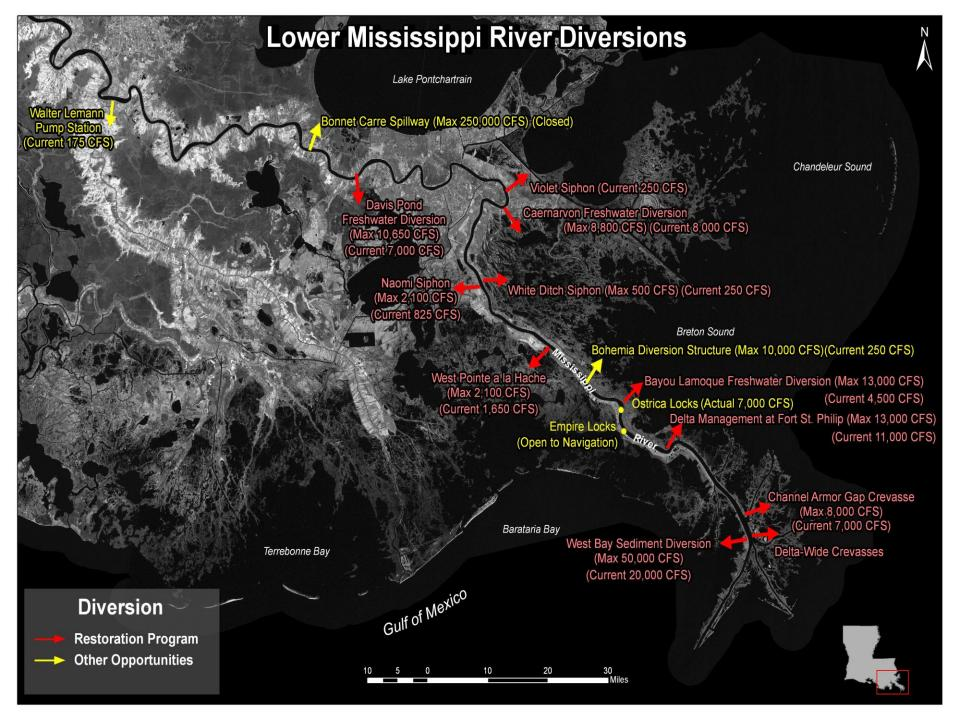
Sediment Dredged from Federal Navigation Channels

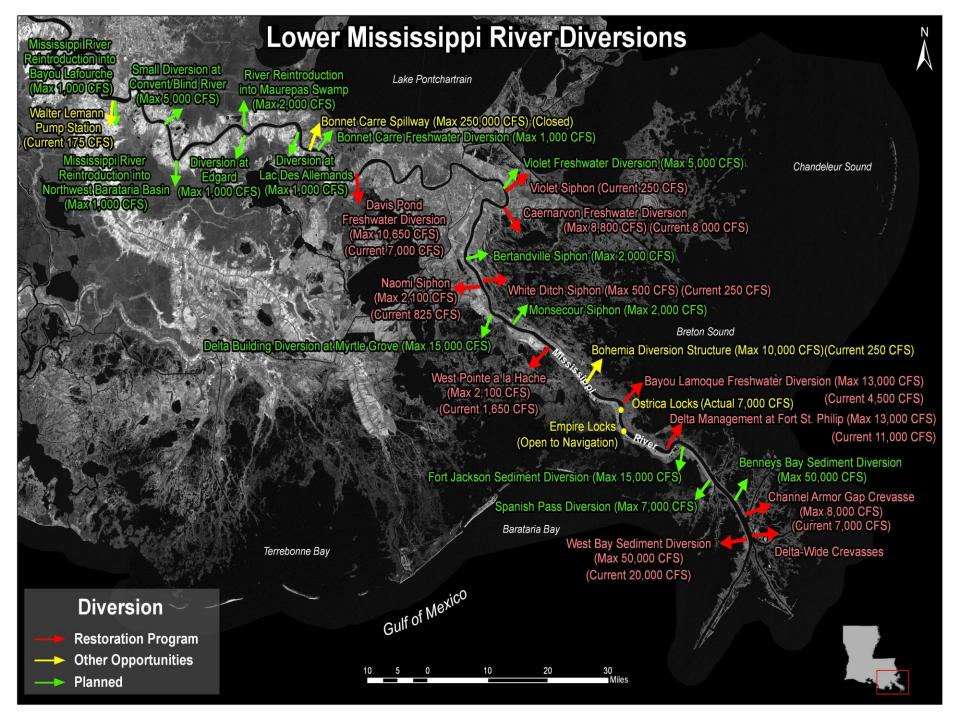
USACE 2010 Maintenance dredging program

- Maintenance Dredging = 91.4 MCY / 69.9 MCM
- Beneficial Use = 20.8 MCY / 15.9 MCM (23% OR 51%)
- Fluff = 15.7 MCY / 12 MCM
- Remote Sediment = 25.1 MCY / 19.2 MCM
- Suitable for Beneficial Use but disposed= 29.8 MCY / 22.8 MCM

(Note: Sediment needed to offset one year land loss = ~25 MCY)



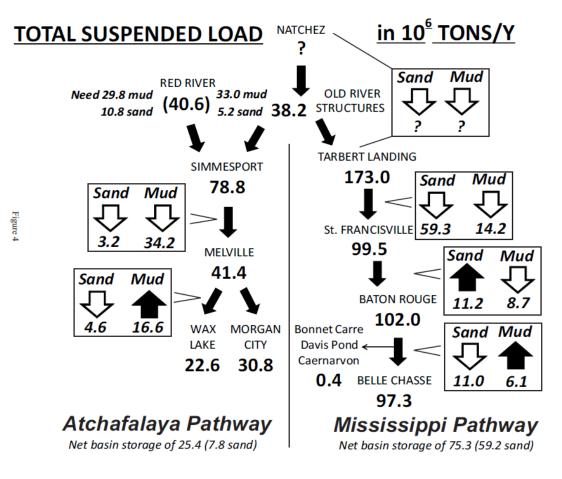




Sediment Diversions

- Diversions replicate / re-establish deltaic processes by building land and transporting freshwater, sediment & nutrients.
- Building land via diversion is slow and episodic as compared to emplacement of dredged sediment to create wetland but saves energy.
- Study of fluvial sediment dynamics along with monitoring of existing diversions are important to understand the land building processes.
- River sediment dynamics/distribution have been altered by human activities in the past century.
- Diversions must be designed to optimize sediment transport than freshwater and be coupled to robust sediment management by dredging sediment from resultant downstream shoals.
- Determining the sediment budget is critical to the efficient use of diversions and beneficial use of sediment.

Mississippi and Atchafalaya Rivers Sediment Budget (2008-2010)



- Proportion of suspended sediment at ORC differs from the 70:30 water split of Mississippi and Red River discharge due to the distinct Red River suspended sediment load.
- Sand is apportioned between the LMR and Atchafalaya pathways at a 83:17 ratio, and fines at a 60:40 ratio.
- An examination of water and suspended sediment ratios of individual water exits downriver of Belle Chasse indicates that there is a progressive downstream reduction in the efficiency of these channels in passing sediment.

Allison et al. 2012

Diversions – Important Questions

- "Where" to reconnect the River with the surrounding basins to get the most out of a diversion?
- What are the criteria for placement of diversions?
- How many reconnections or diversions are optimal and why?
- What are the pros and cons of large vs. small sediment diversions?
- What are the obstacles in implementing large diversions of river water and sediment?
- What are the requirements to maintain and initiate marsh growth vs. diversion characteristics?
- What do the recent river-derived sediment resource evaluations tell us about how much sediment could be used for diversions and what are the ramifications of using this resource?

LCA Delta Hydrodynamic and Delta Management Feasibility Study

- To develop a calibrated hydrodynamic and sediment management model to predict changes in depositional patterns across the system and inform dredging and sediment management
- A 5-year, \$25M cost-share study between CPRA and USACE (MVD and MVN)
- Initial river hydrodynamic steps include
 - River hydrodynamic and sediment transport data collection
 - Geomorphic analysis
 - One-dimensional river hydrodynamic and sediment modeling
 - Multi-dimensional river hydrodynamic and sediment modeling
 - Data management

Land-building Potential Atchafalaya and Wax Lake Deltas


Wax Lake Outlet, which built a subaerial delta only after 31 years of subaqueous deposition in Atchafalaya Bay, but which now is continuing to gain land even following the 2005 and 2008 hurricanes (Barras 2009)

- Overall 1993-2010 growth averaged 1 km²/yr (Allen et al. 2012)
- Estimates of 2008 flood deposition of sediment on the Atchafalaya delta of 4.09 Mt (Holm et al. 2009)

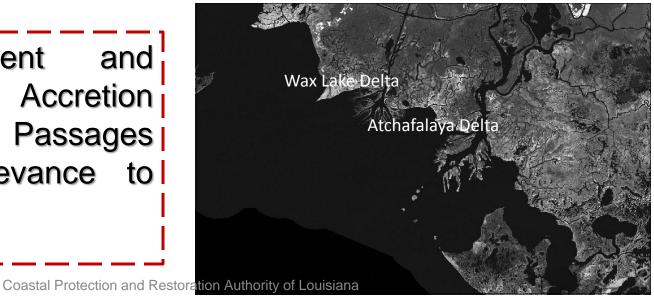


Studies in Atchafalaya Basin / River

Atchafalaya Basin |
Sediment Management |
Plan (ABSMP)



Delta Development and Coastal Marsh Accretion During Cold Front Passages and Floods: Relevance to River Diversion

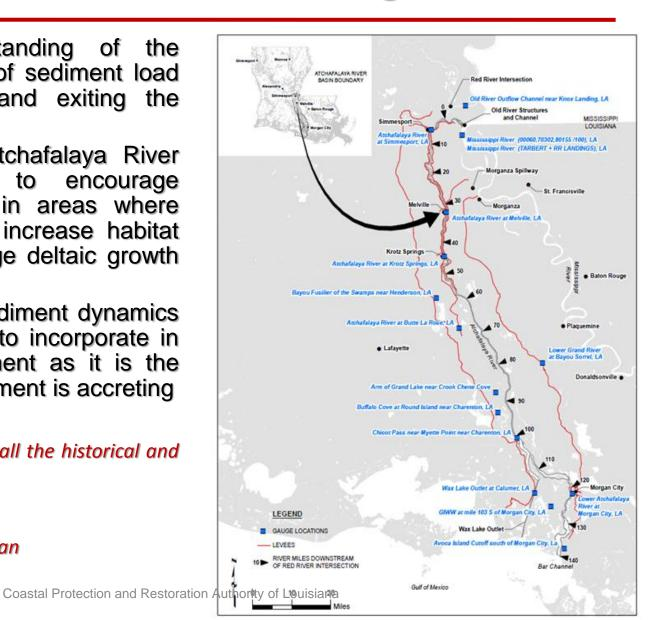


Atchafalaya Basin Sediment Management Plan


- Provide an understanding of the quantity, and quality of sediment load being delivered to and exiting the Atchafalaya Basin
- Describe how the Atchafalaya River can be managed to encourage sediment deposition in areas where sediment is needed, increase habitat continuity, and manage deltaic growth processes.
- Understanding the sediment dynamics and its management to incorporate in LMR Delta Management as it is the only place where sediment is accreting

Deliverables

- Inventory & catalogue of all the historical and current data
- Sediment Budget
- Sediment Management Plan



Average Annual Atchafalaya Basin Sediment Budget (2000-2010)



Atchafalaya Basin Sediment Management Plan Key Points

Various options to increase sediment availability for coastal restoration are:

- Possible construction of third basin north of Morgan City
- Optimization or increase, of sediment load entering the Atchafalaya Basin at the Old River Control Structure
- Utilization of sediments deposited in Grand Lake, Big Bayou Pigeon, Bayou Darby, Murphy Lake etc.
- Sediment from Atchafalaya Basin can be used for various projects viz. river diversions, shoreline protection, marsh restoration, ridge restoration, and oyster barrier reef restoration, identified in Louisiana's 2012 Comprehensive Master Plan

Delta Development & Coastal Marsh Accretion during Cold Front Passages & Floods: Relevance to River Diversions



This project provides quantitative linkages between forcing physical processes, sediment transport, and deposition in the present Mississippi-Atchafalaya Rivers system.

Relevance to CPRA: It is designed to collect necessary data to help better understand sediment dynamics and sediment distribution in a system that is used to mimic what is to be expected from river diversions intended to offset coastal land loss.

SEDIMENT

OCS Waters, State Waters, Coastal Zone Lower Mississippi & Atchafalaya River

Sediment Borrow Area

Borrow Area Monitoring

- Infilling rate
- Slope Stability Issues
- Hypoxia

Monitoring Programs

- BICM Barrier Island Comprehensive Monitoring Program
- WAVCIS Met-Oceanic Data
- Eustatic Sea Level Rise
- Subsidence

Borrow Area Management

- Hypoxia
- Optimal Utilization
- Location vs. project/pipeline
- Location vs. Delineation of potential sand sources in OCS

Sediment Evaluation

- Protocol of exploration
- •Evaluation of potential areas
 - Offshore/State & Federal Waters
 - **•Lower Miss River**
 - Atchafalaya River
- LCA Miss River Delta Mgmt Study
- Atchafalaya Basin Sed Mgmt Plan
- Delta Development Study

Sediment Data Management (LASARD)

Protocol for standardization of data acquisition

Sediment Management

- Sediment Resources
- Sediment Budget
- Diversions
- Sediment Dredged from Nav Channel

Policy/ Regulation

- •Federal Standard
- Environment Issues
- Prioritization of allocation

Pipeline/O&G

•MMS NTL

Sea Level Rise Policy

Coordination with

BOEM

Permit (G&G, CR Issues); Lease for OCS sand:

USACE

IRSM; BUDMAT;

GOMA

GRSMMP; **GRMMP**

LDNR/CMD

CZM; Consistency Determination;

Mitigation

CWPPRA, LCA, & OTHER FEDERAL

AGENCIES

LOUISIANA SEDIMENT MANAGEMENT PLAN (LASMP)

Summary

- Utilization of renewable fluvial sediment resources is critical for ecosystem restoration but for a cost effective, systematic, and sustainable ecosystem restoration of coastal LA, sediment management (LASMP) is crucial
- Near Term land building: Dedicated dredging of sediment from borrow areas in the river (and offshore) as well as beneficial use of sediment dredged from federal navigation channels.
- Long-term sustainability: Re-instating the natural sediment input to coastal LA via large diversions at appropriate places to mimic delta building processes.
- 4. A robust sediment management plan is critical for responsible management of limited sediment resources, and ABSMP provides for the first time a comprehensive Sediment Management Plan of a river basin vis-à-vis coastal restoration